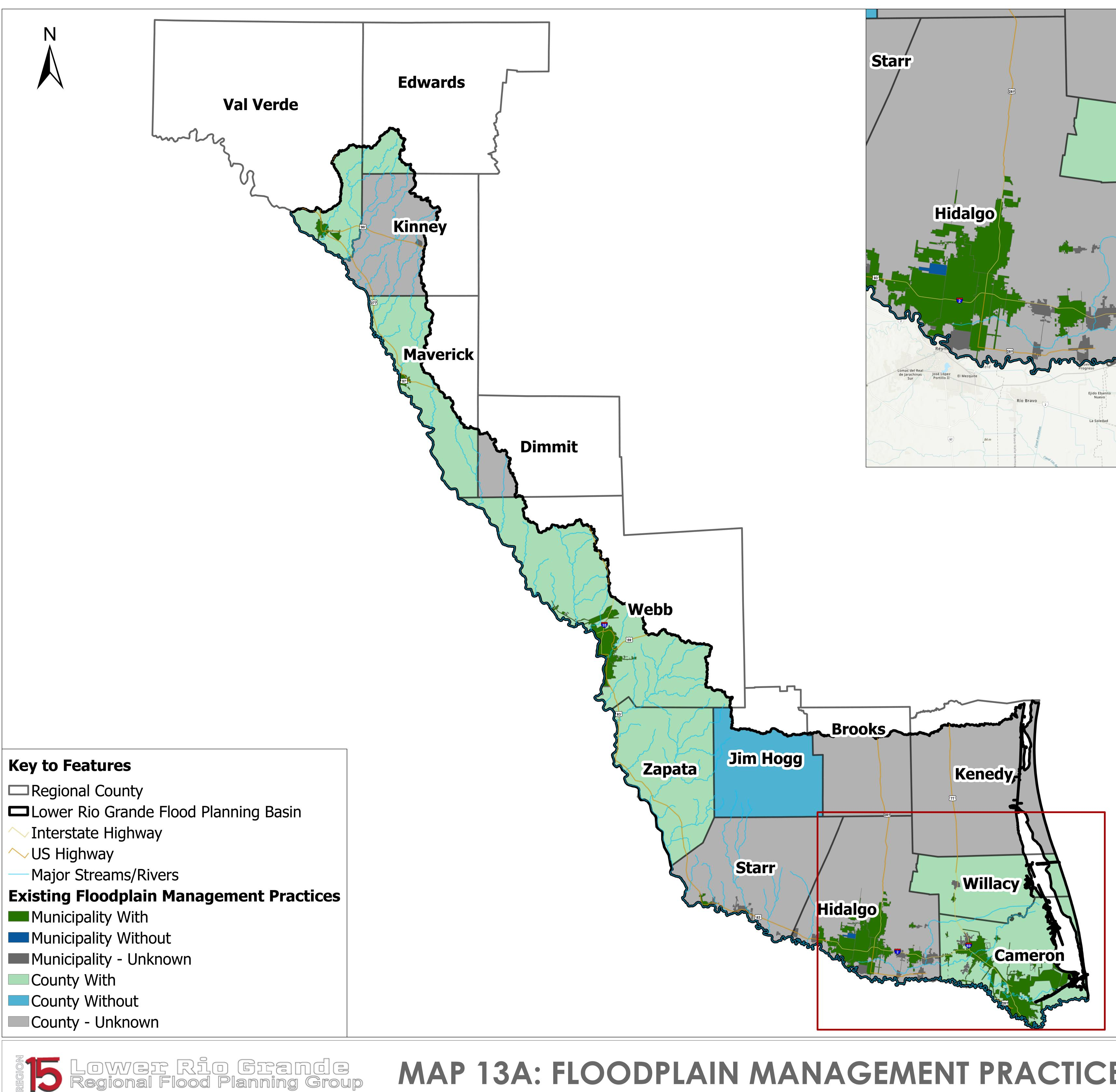
2023 REGIONAL FLOOD PLAN REGION 15 LOWER RIO GRANDE

VOL. 2-3

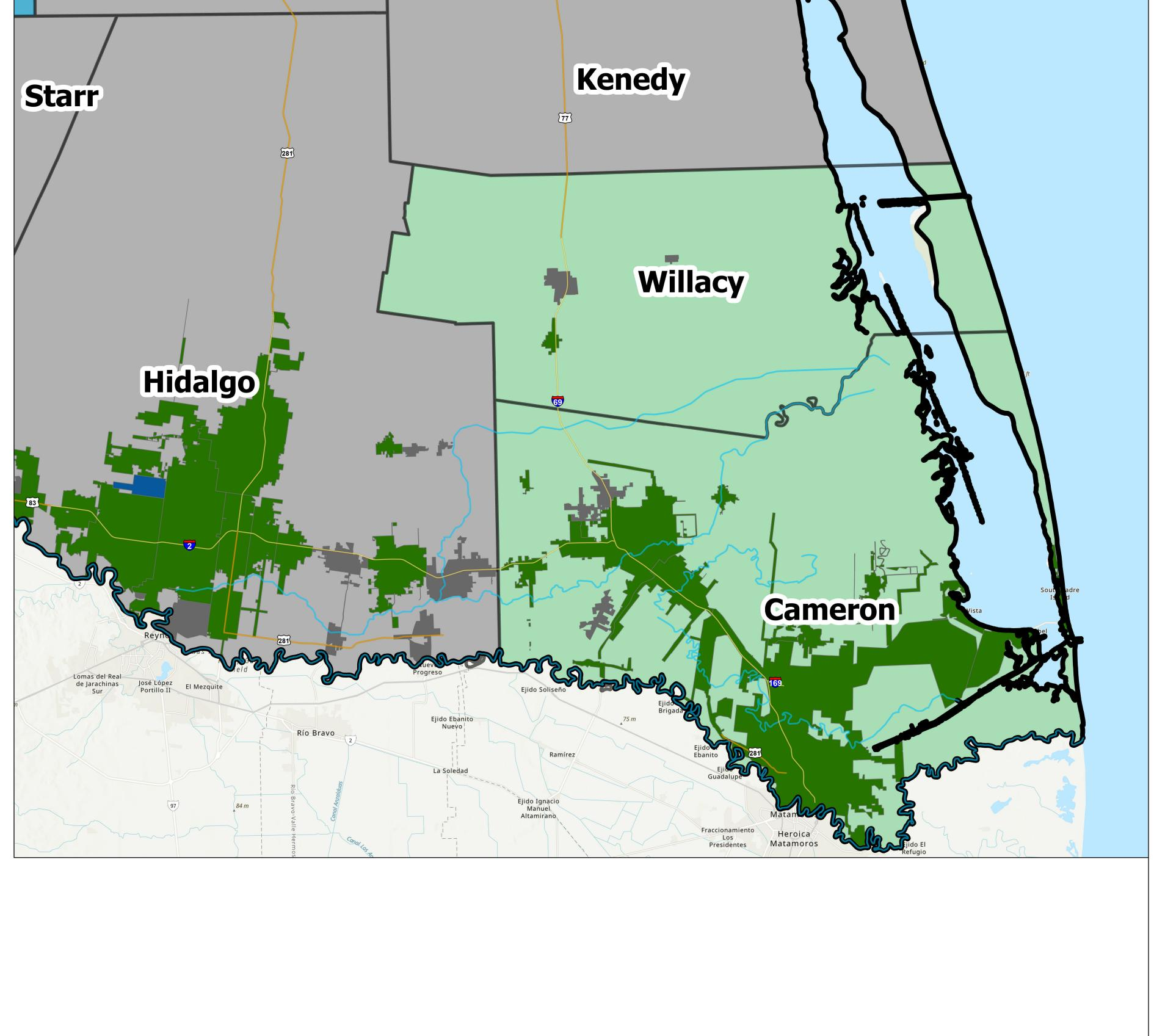




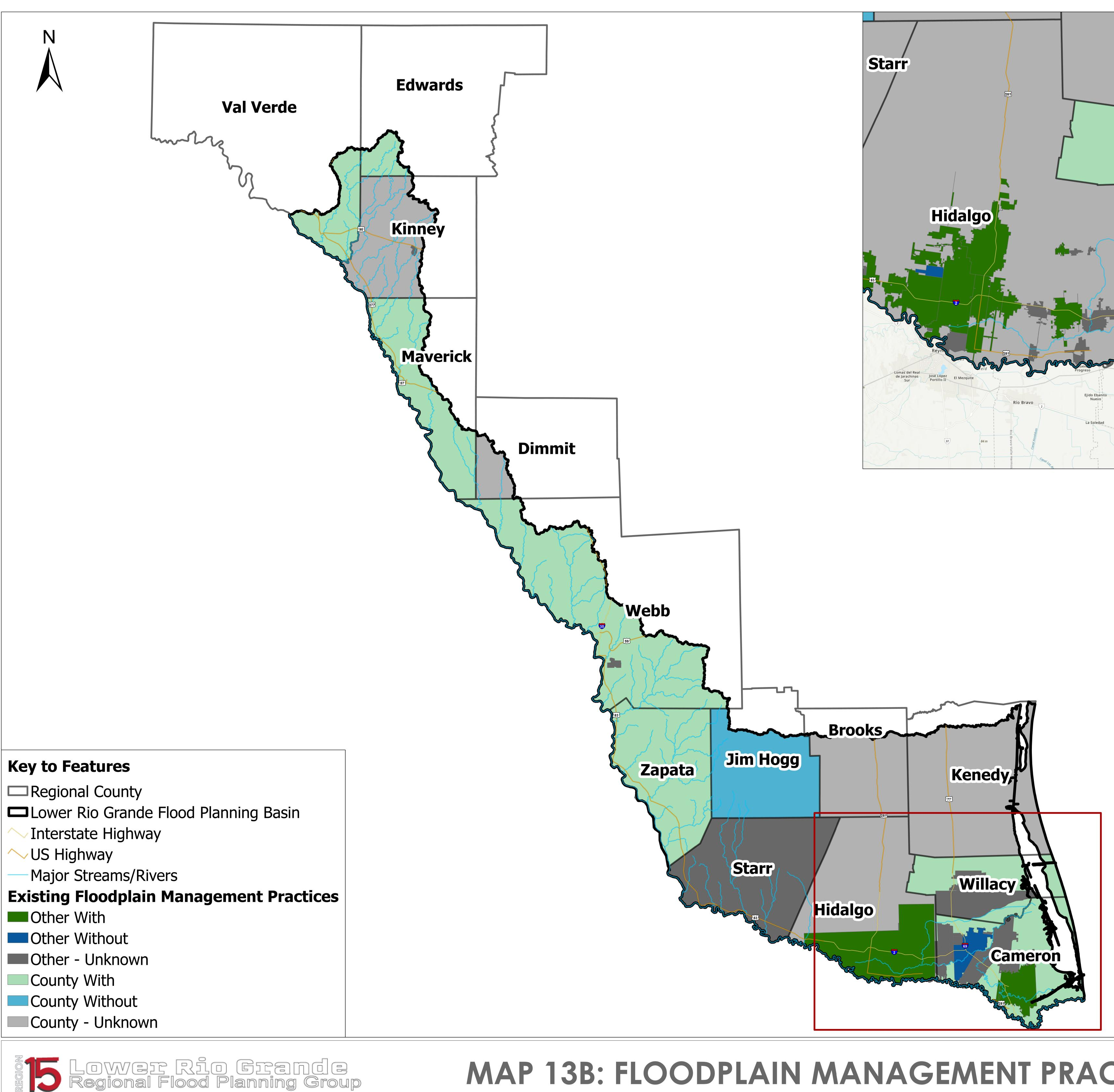
MAPS 13A-22



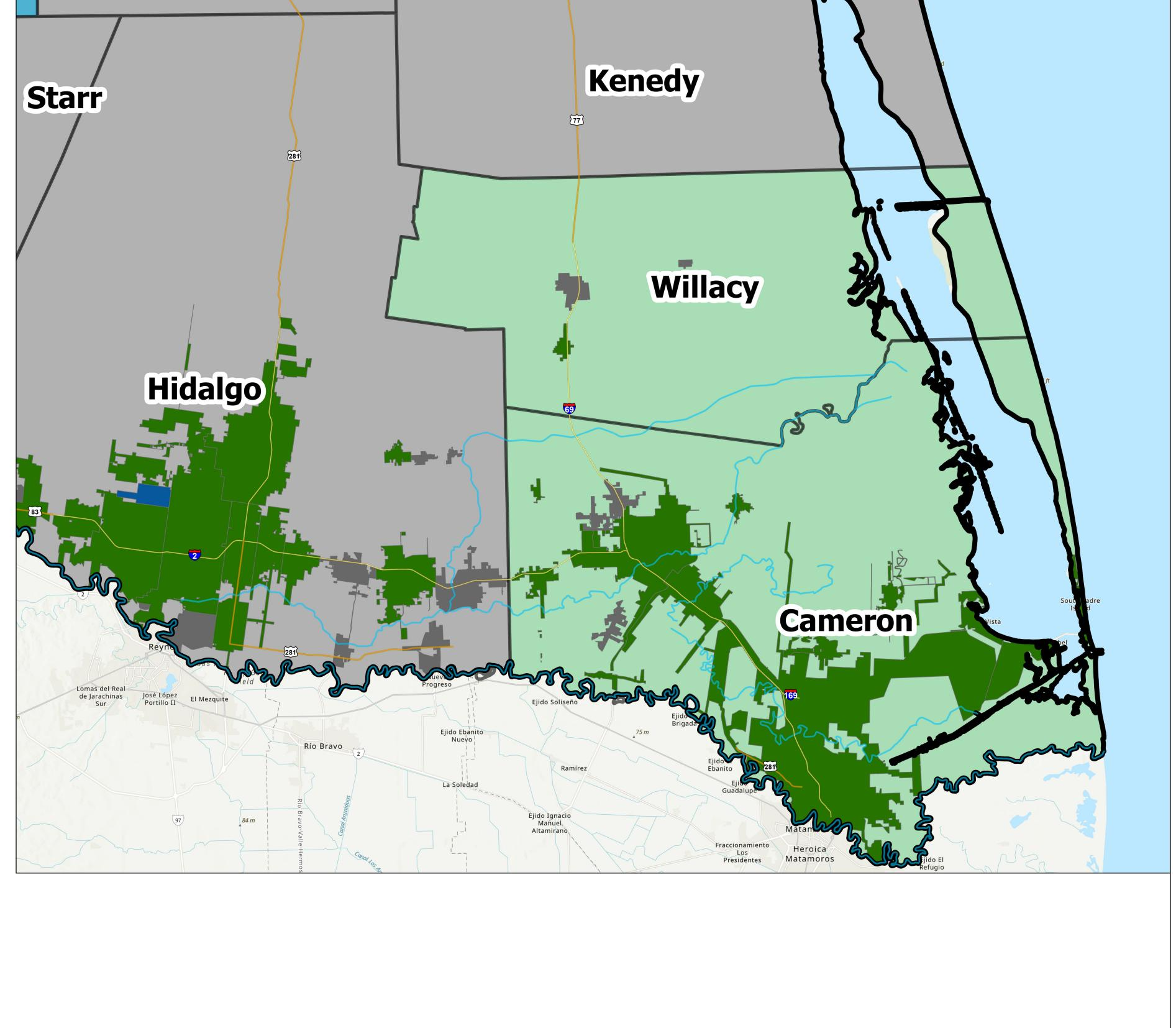
MAP 13A: FLOODPLAIN MANAGEMENT PRACTICES (MUNICIPALITIES)

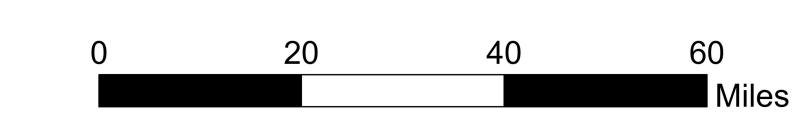


60 20 Miles

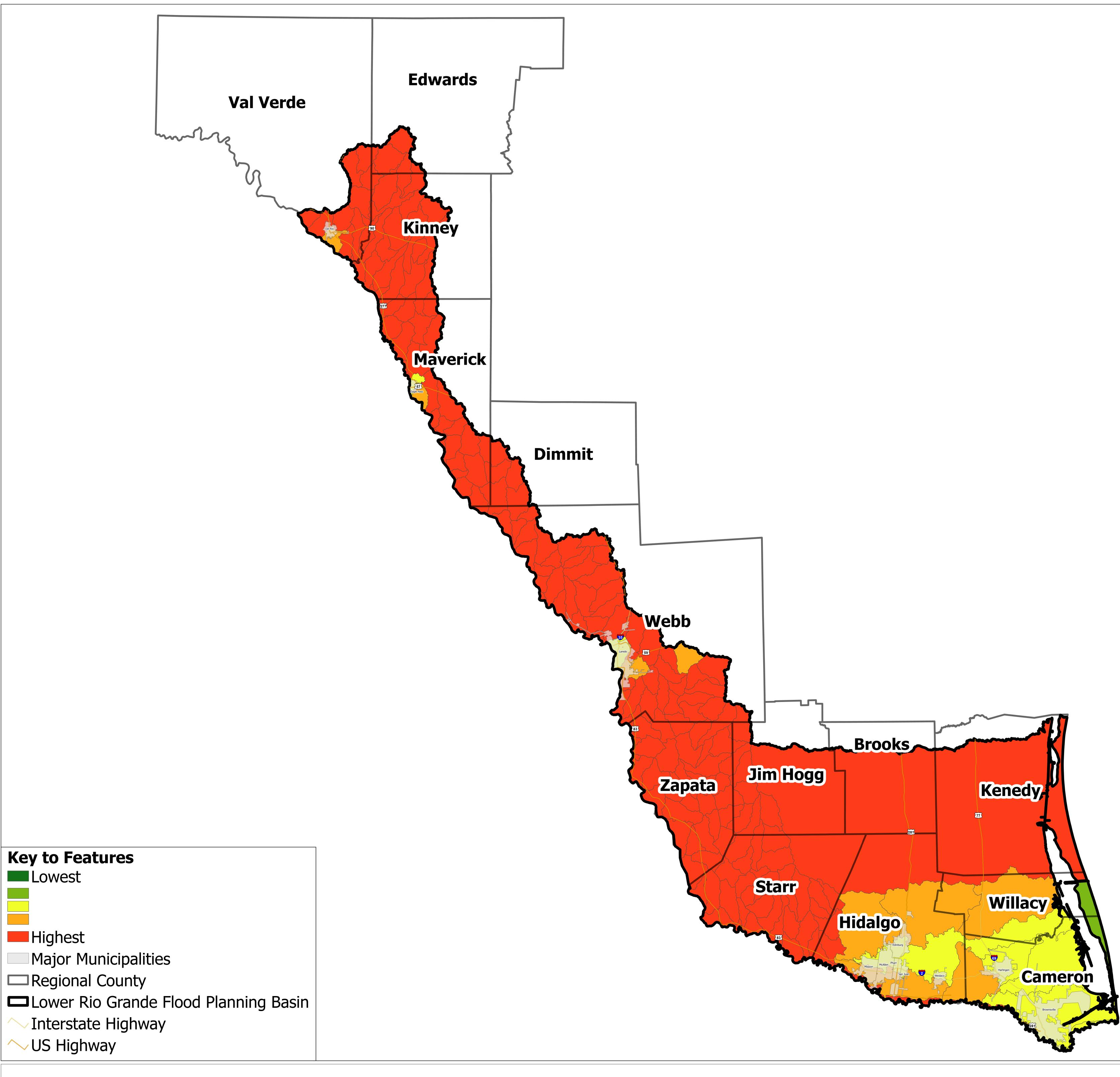


MAP 13B: FLOODPLAIN MANAGEMENT PRACTICES (OTHER)





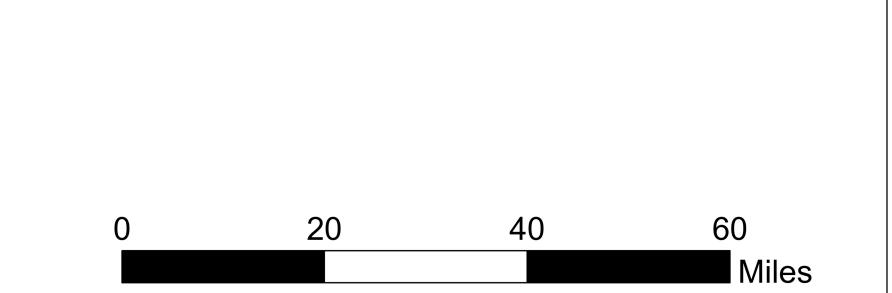


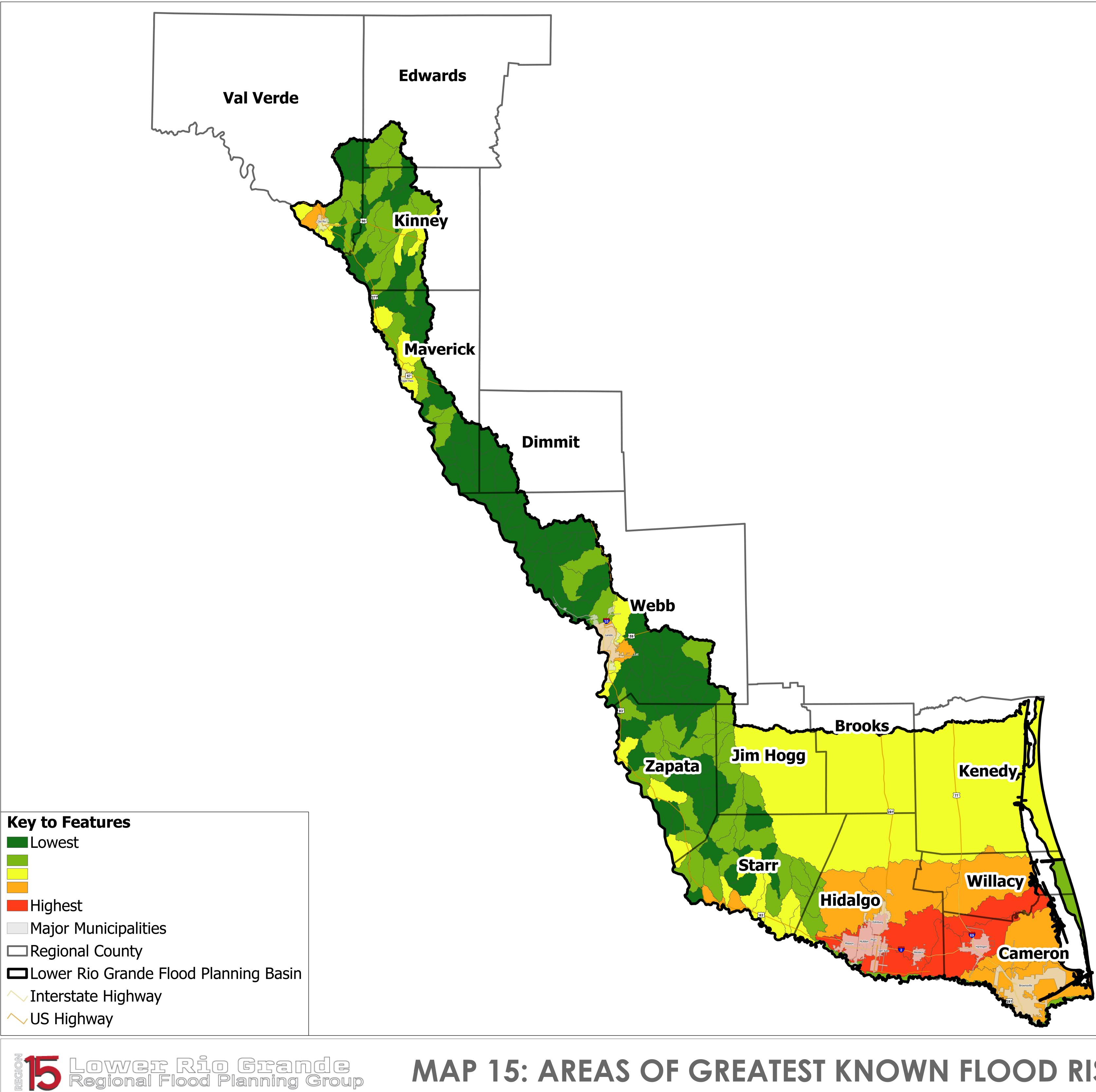




5 Lower Rio Grande MAP 14: GREATEST GAPS IN FLOOD RISK KNOWLEDGE Regional Flood Planning Group

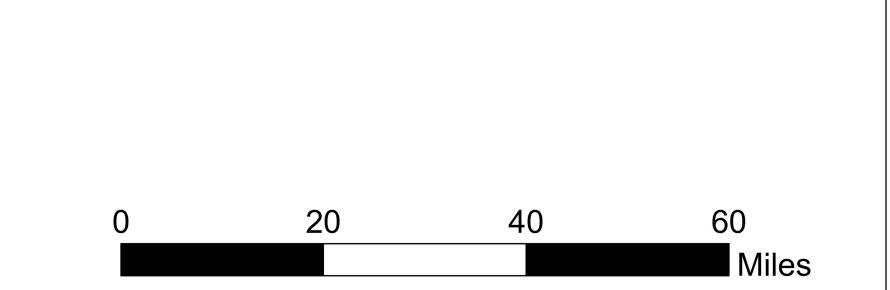


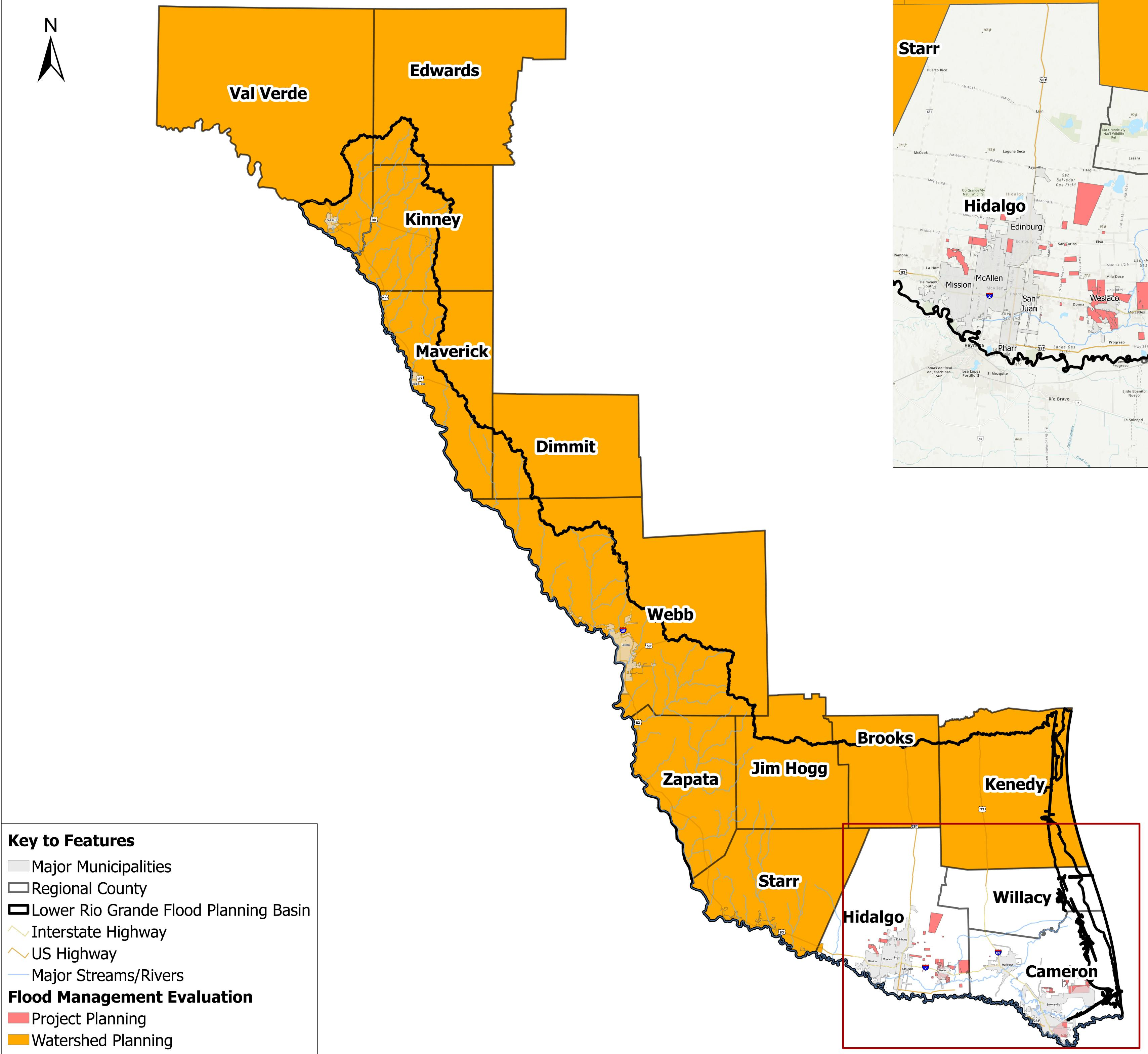




MAP 15: AREAS OF GREATEST KNOWN FLOOD RISK



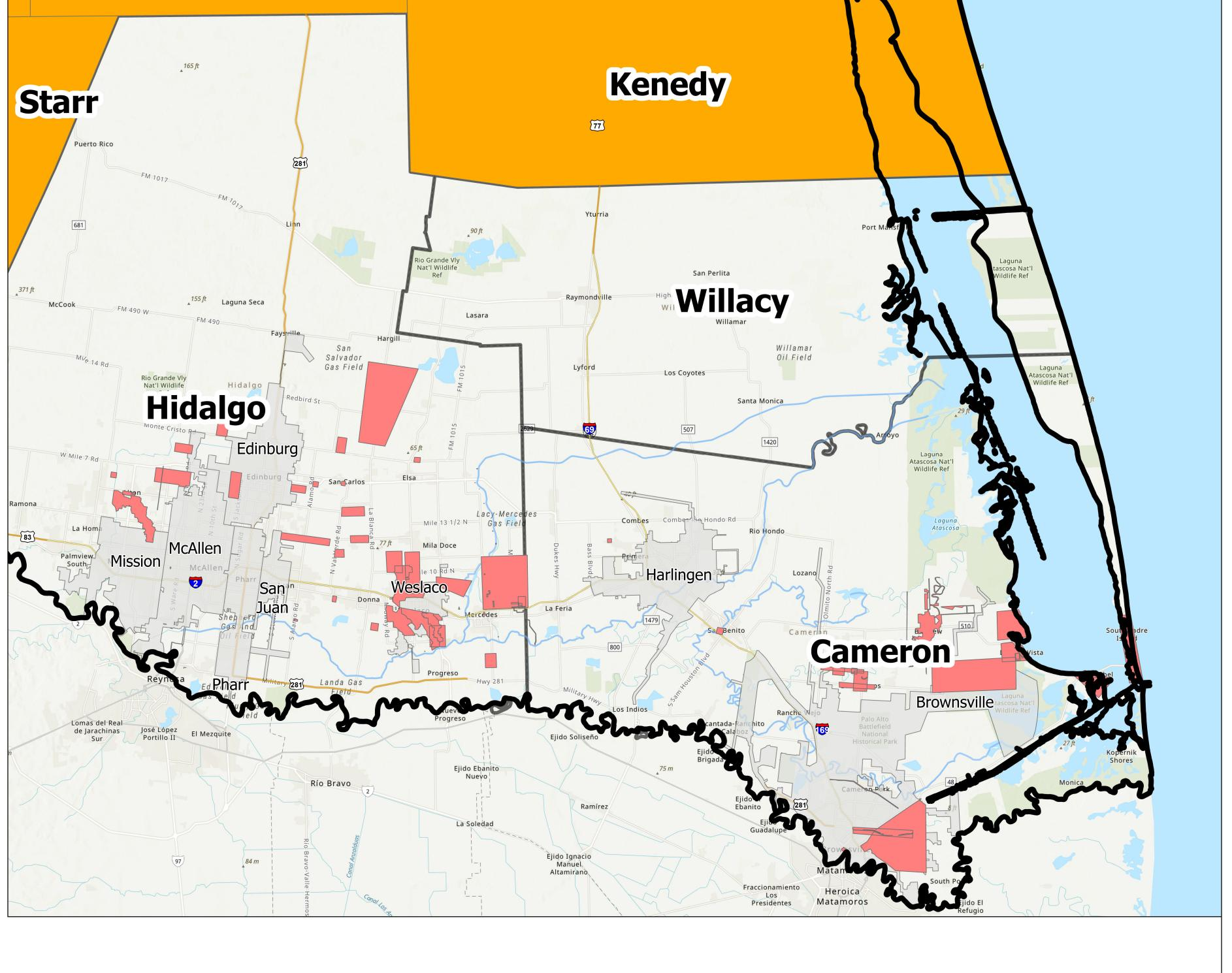


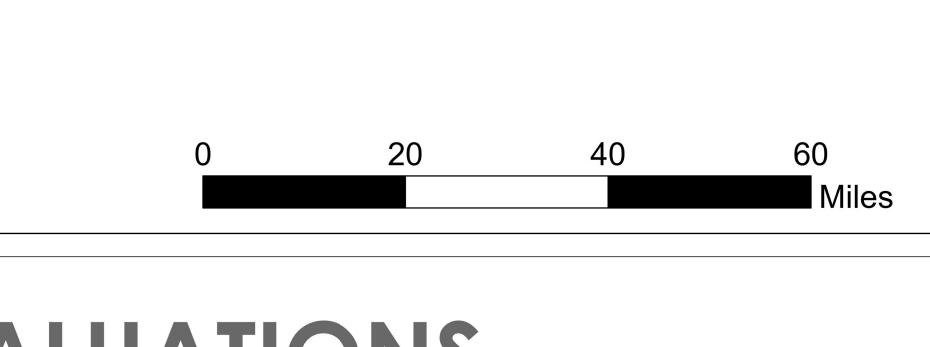


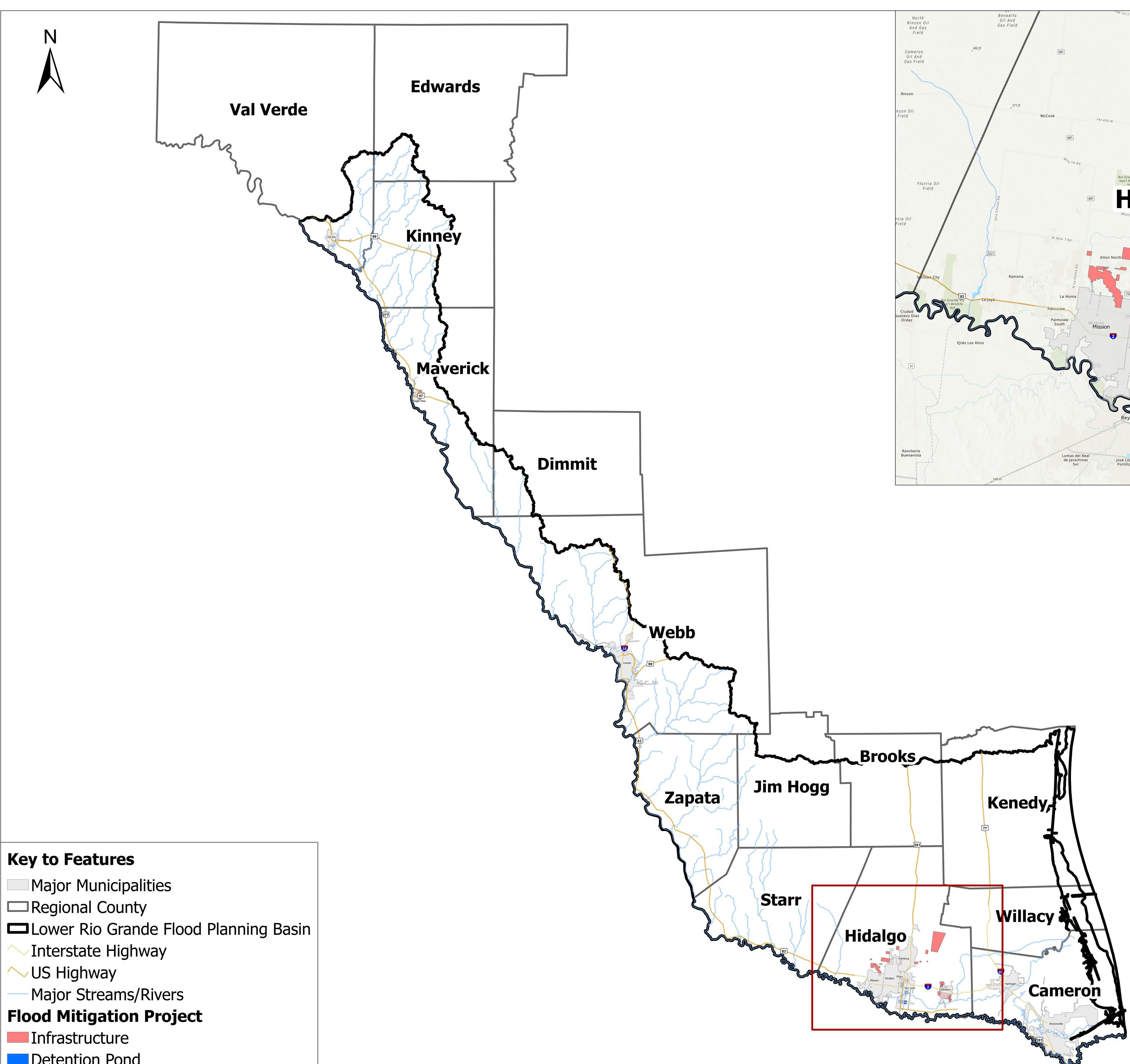
Key to Features



MAP 16: POTENTIAL FLOOD MANAGEMENT EVALUATIONS



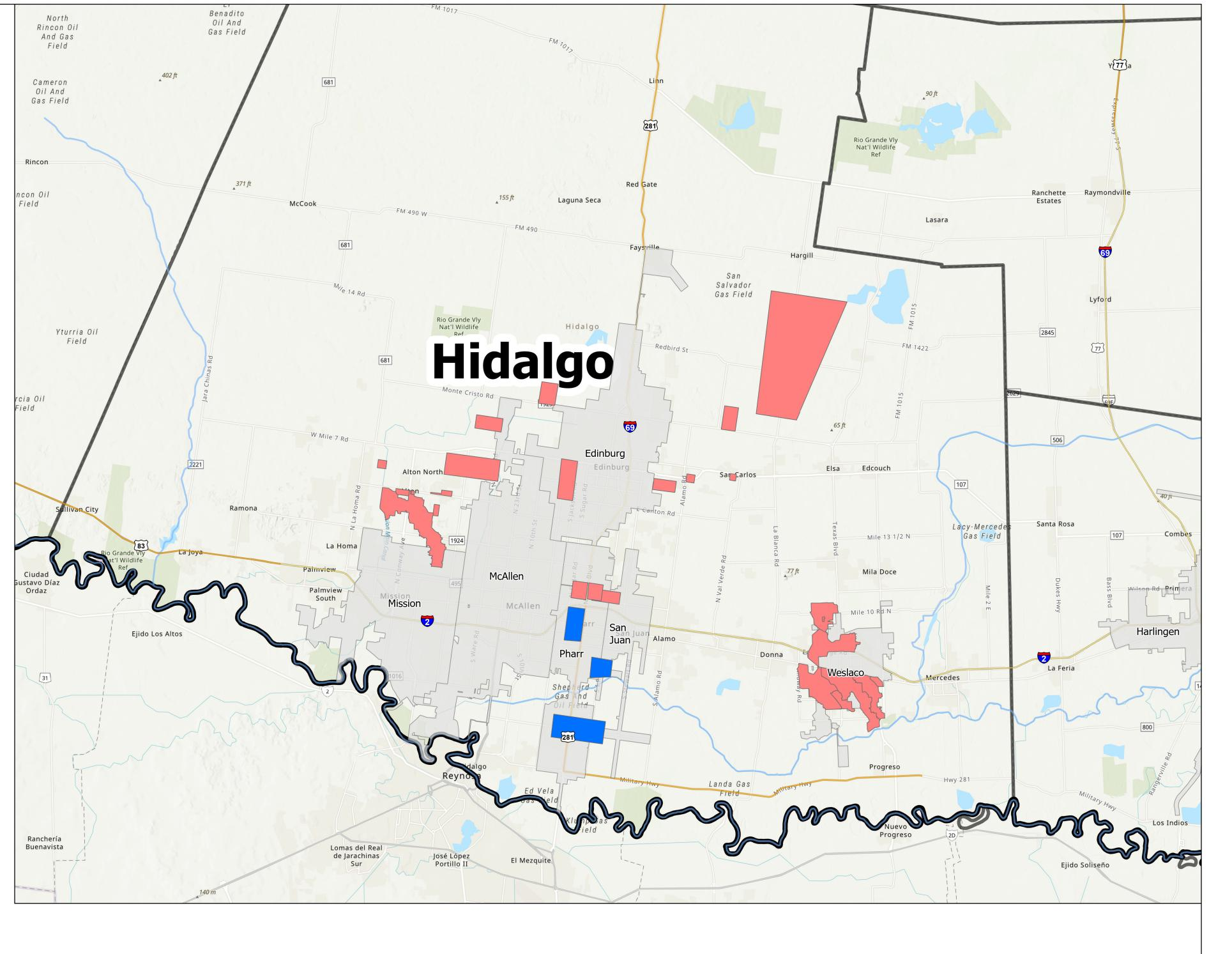


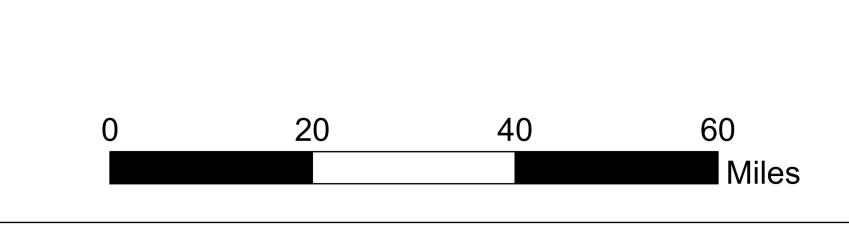


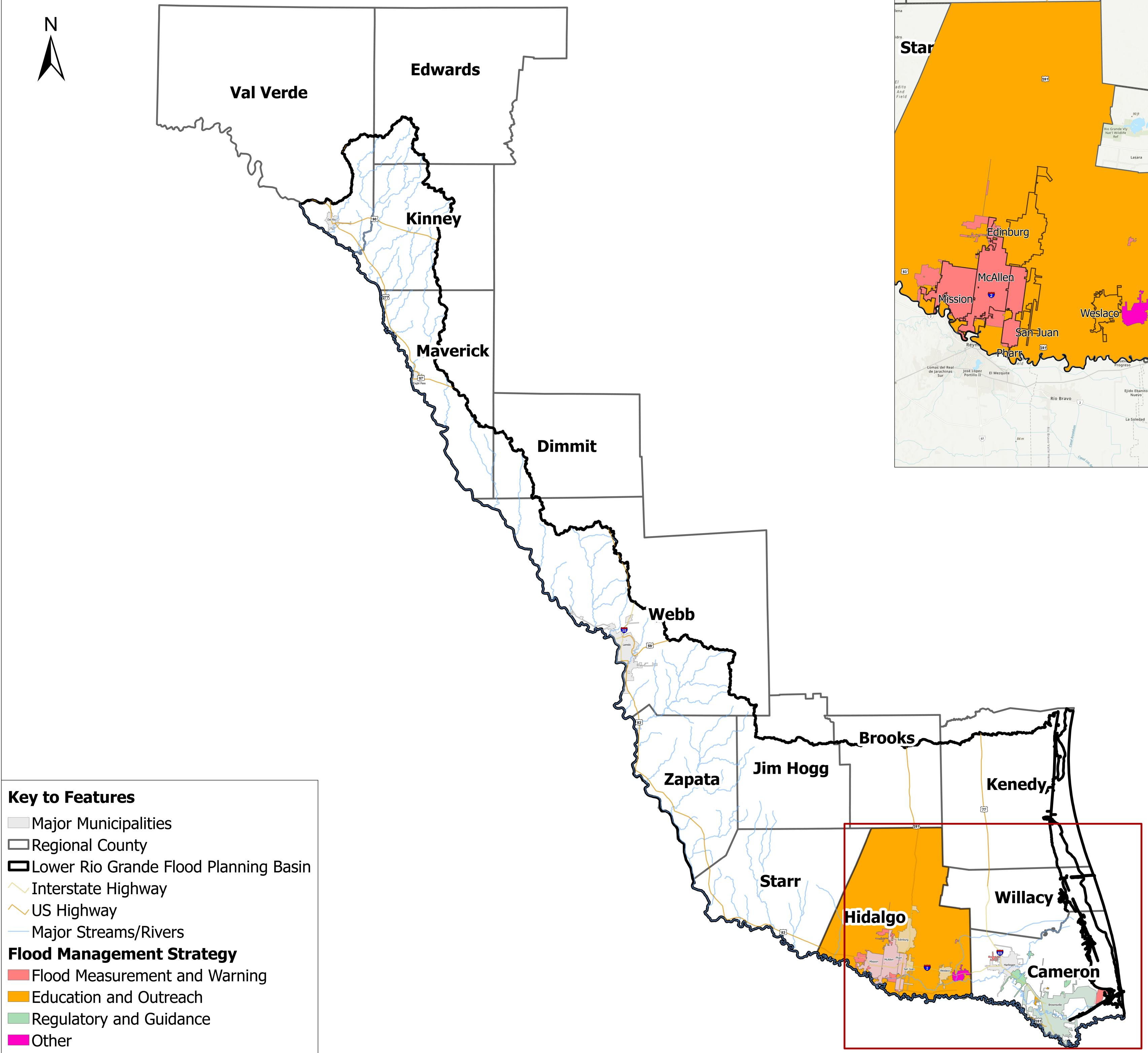
- Detention Pond



MAP 17: POTENTIAL FLOOD MITIGATION PROJECTS



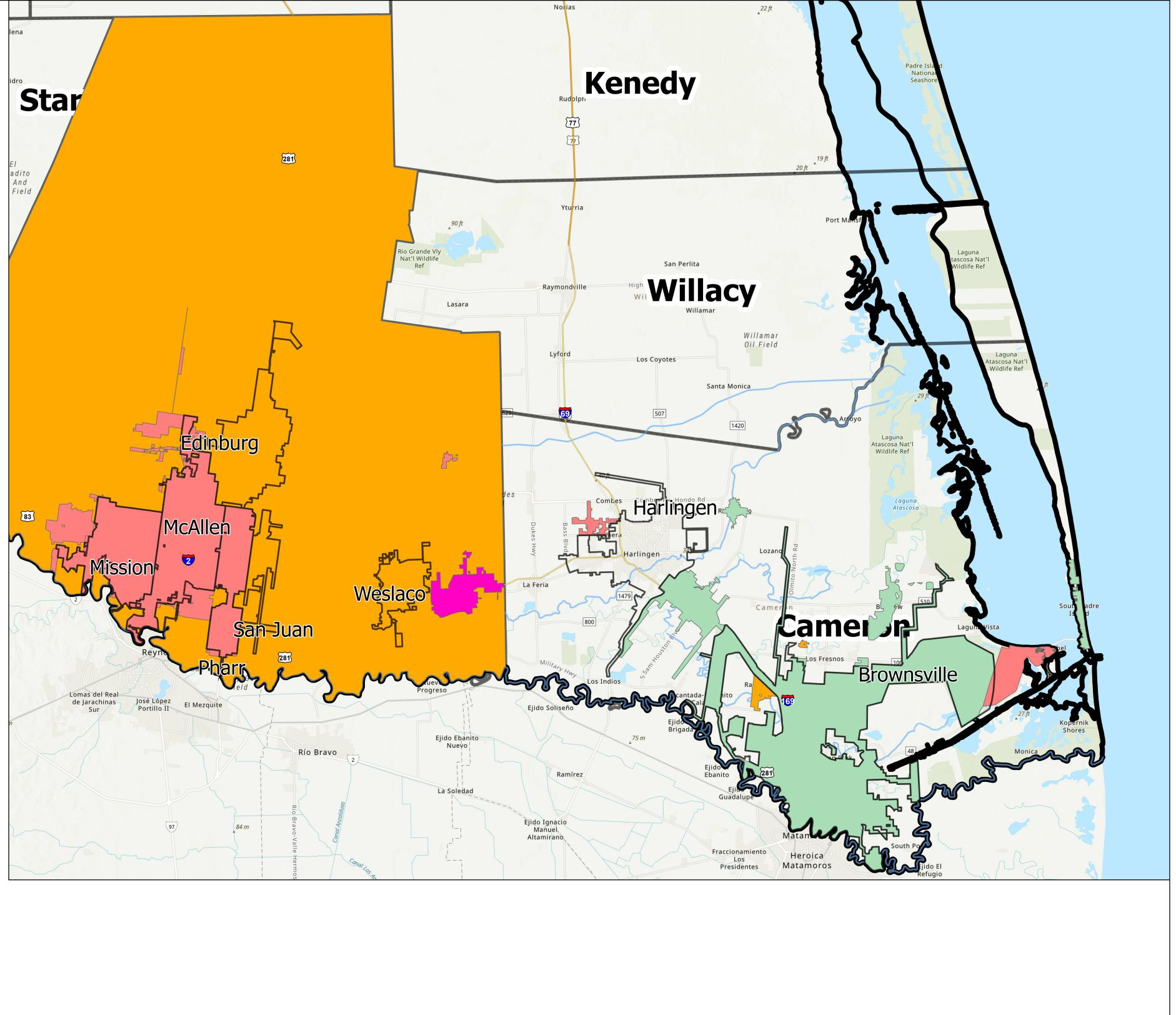




Regional County Flood Management Strategy

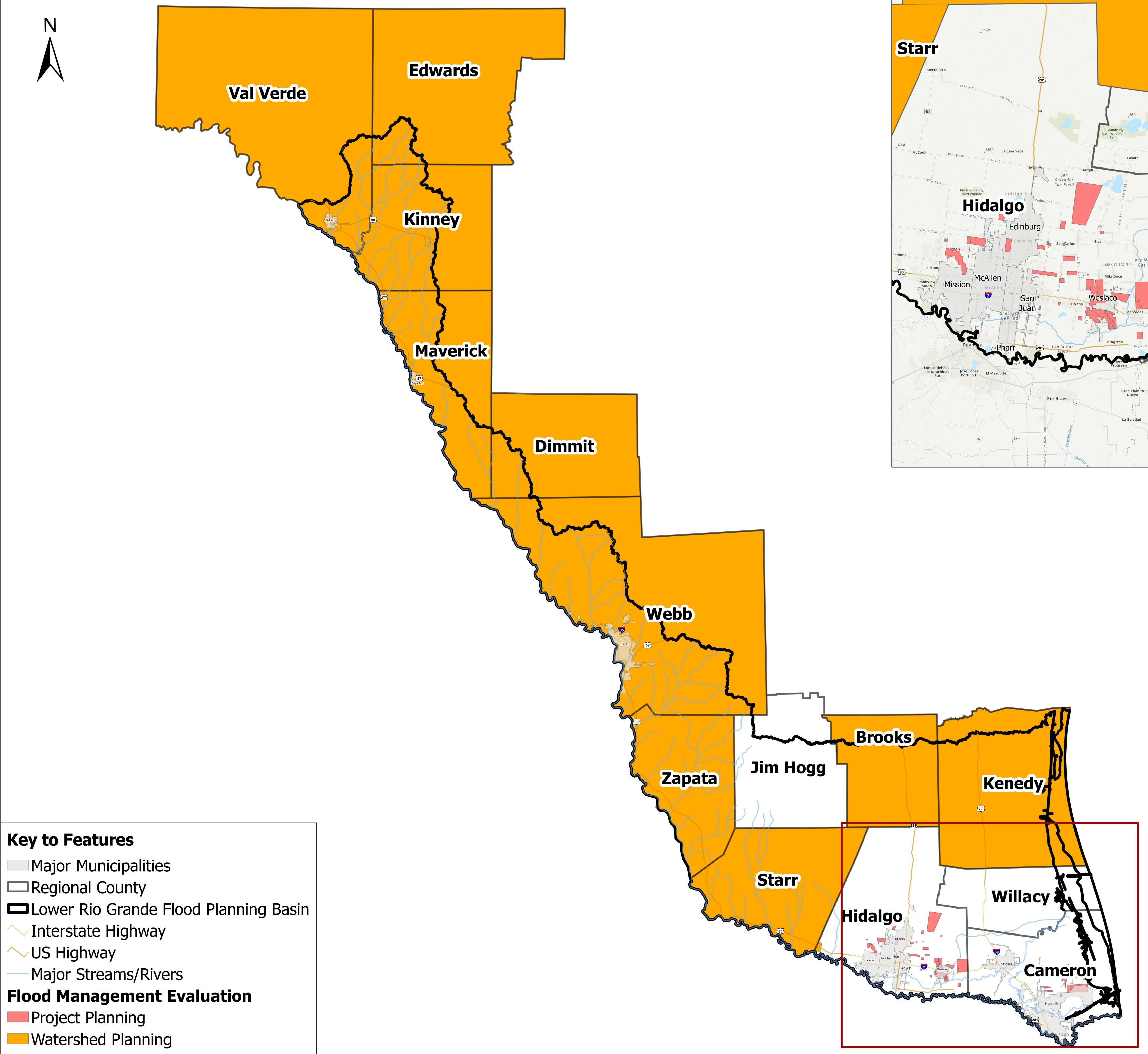


MAP 18: POTENTIAL FLOOD MANAGEMENT STRATEGIES





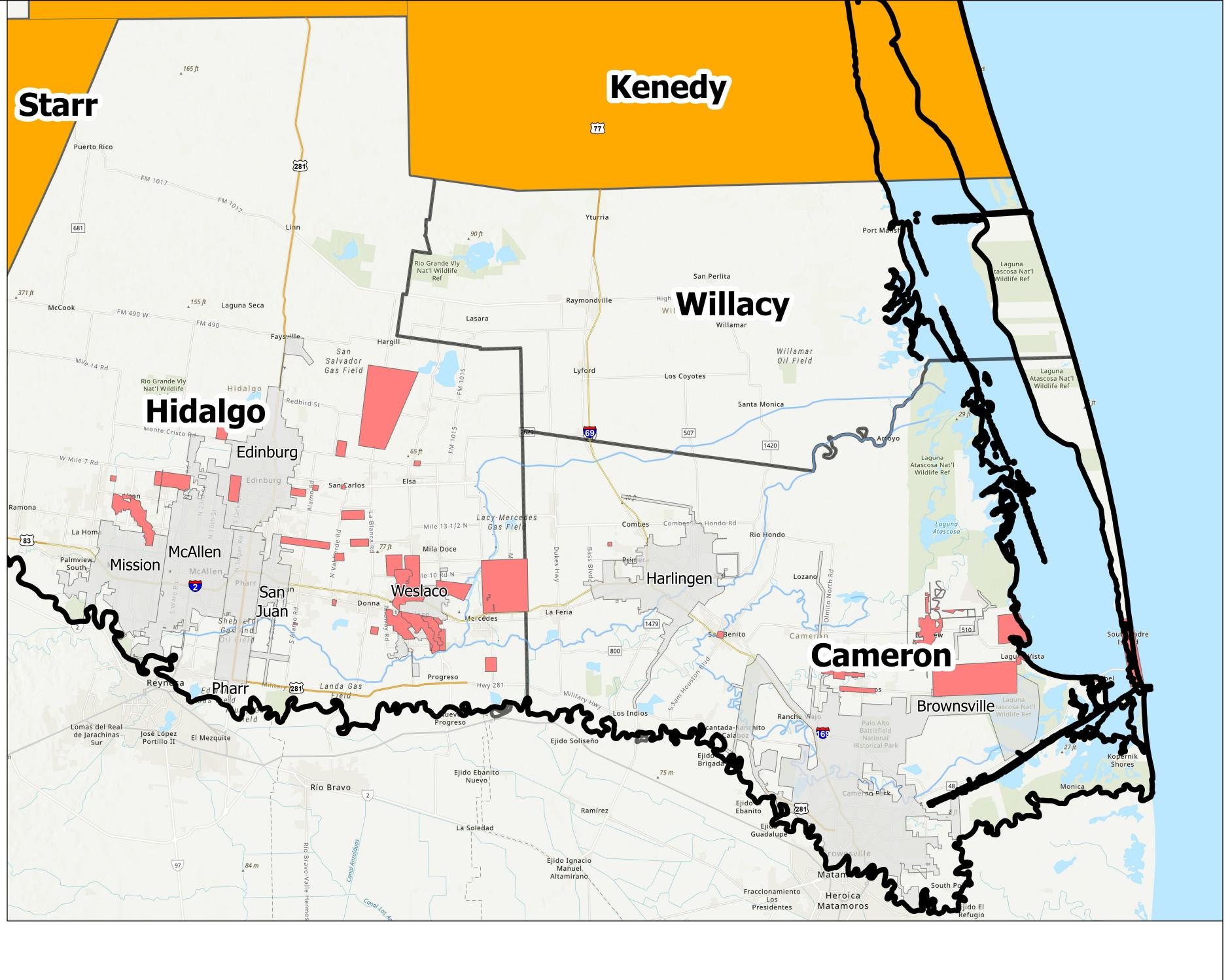


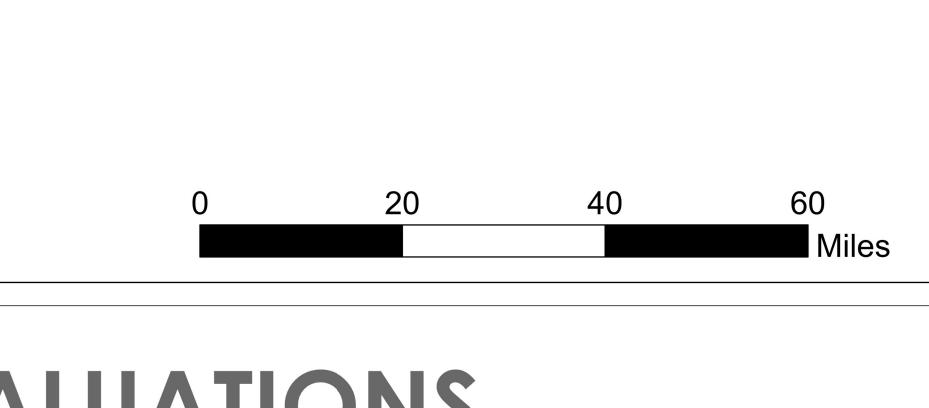


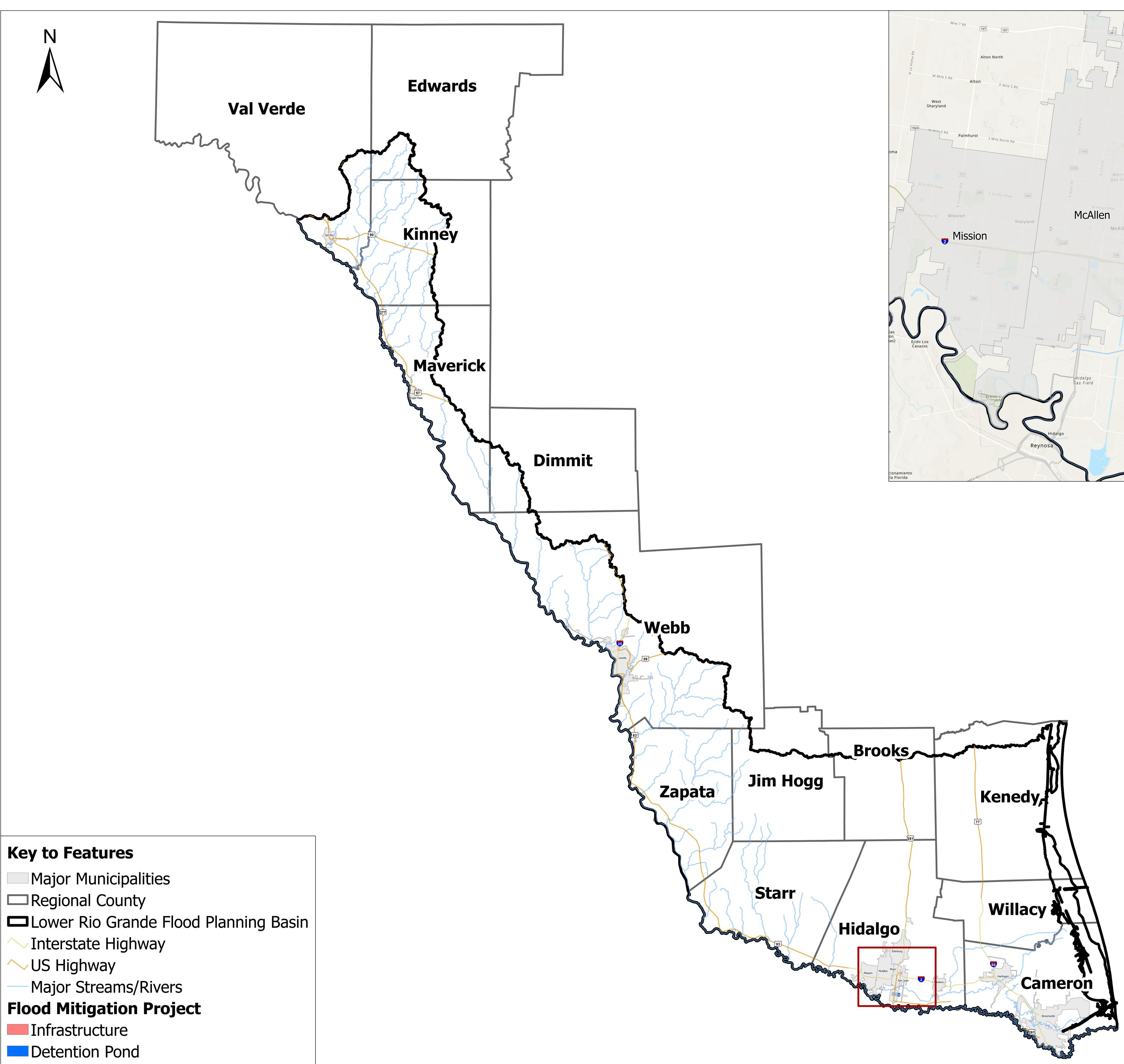
Key to Features



5 Lower Rio Grande MAP 19: RECOMMENDED FLOOD MANAGEMENT EVALUATIONS Regional Flood Planning Group

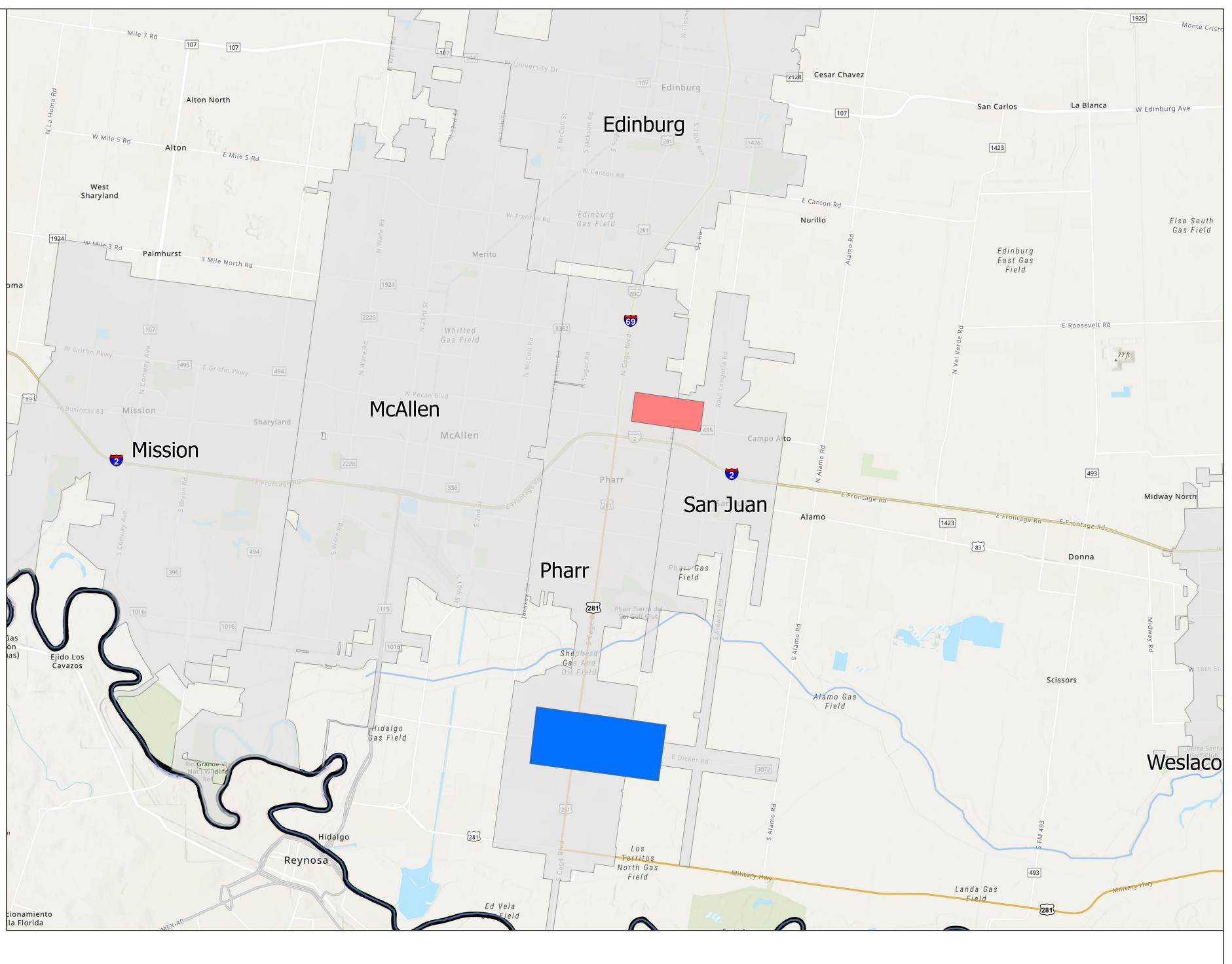






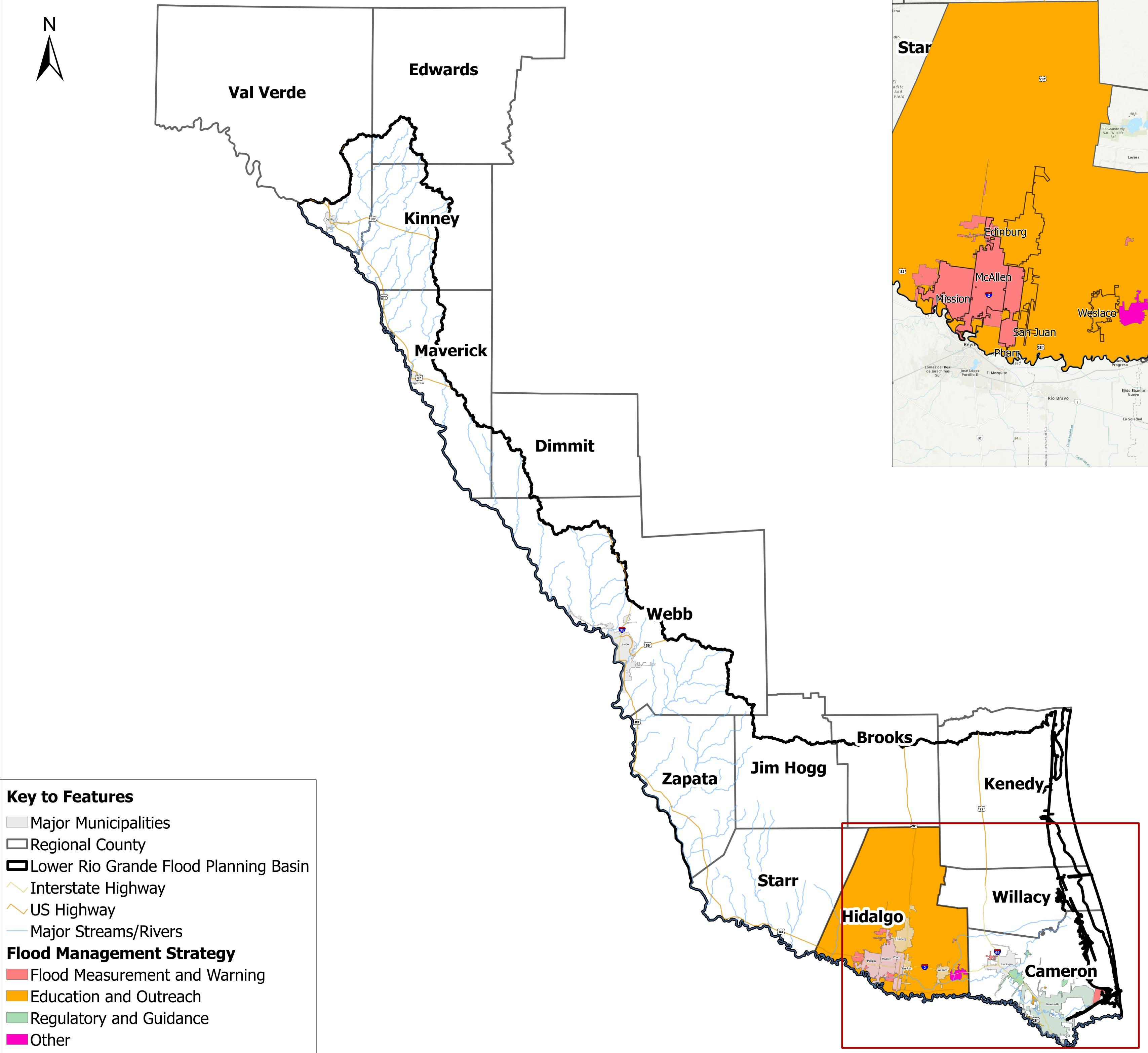


5 Lower Rio Grande MAP 20: RECOMMENDED FLOOD MITIGATION PROJECTS





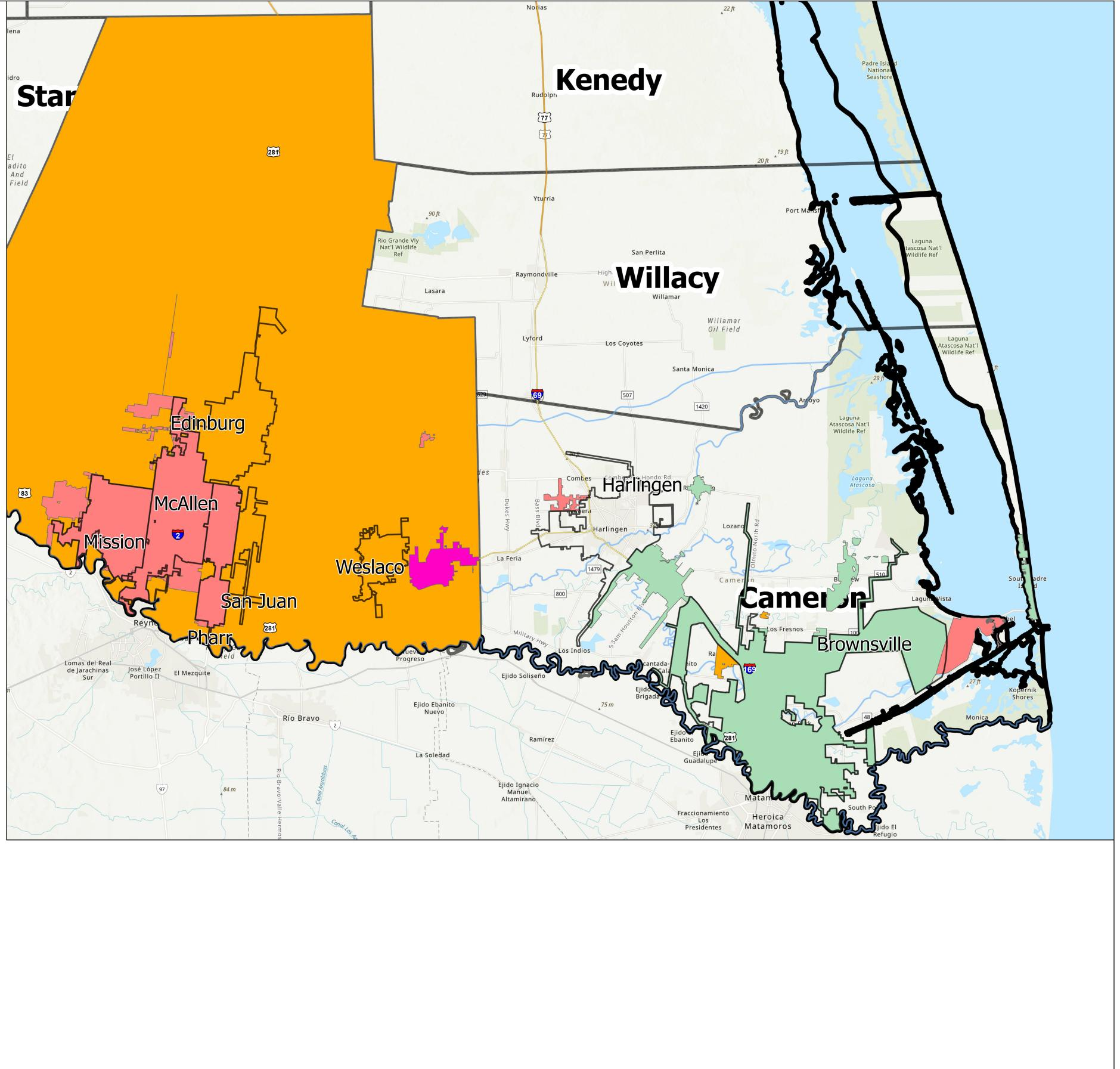


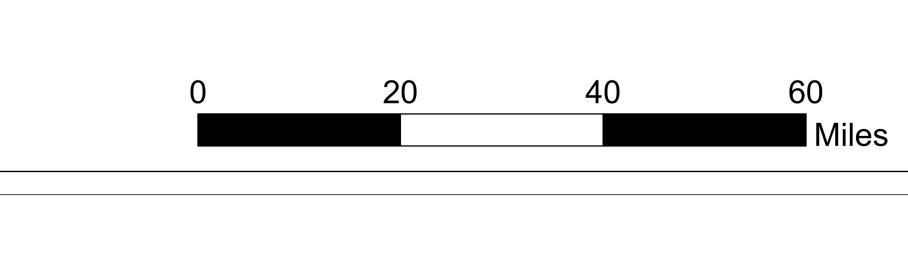


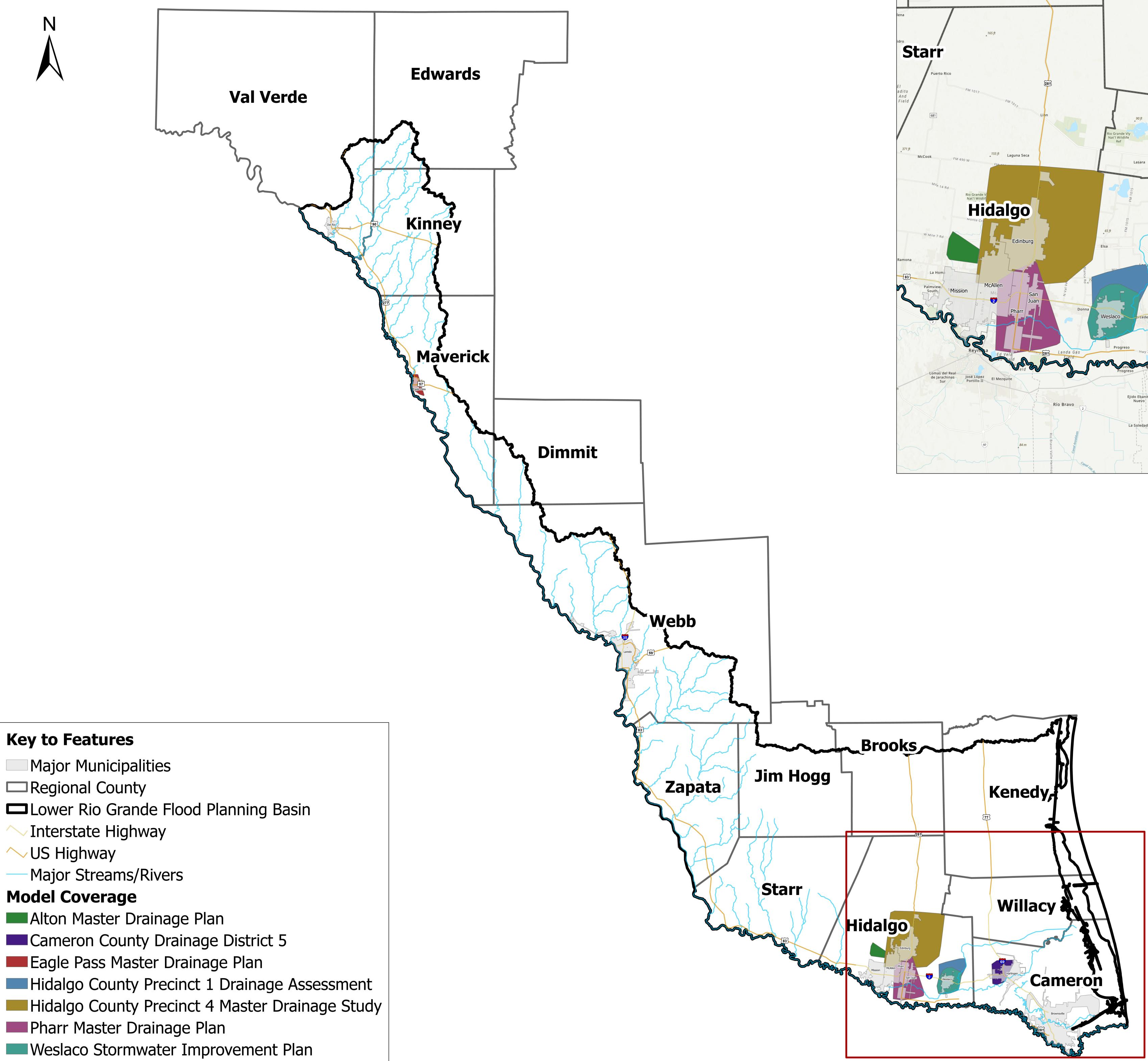
Regional County Flood Management Strategy



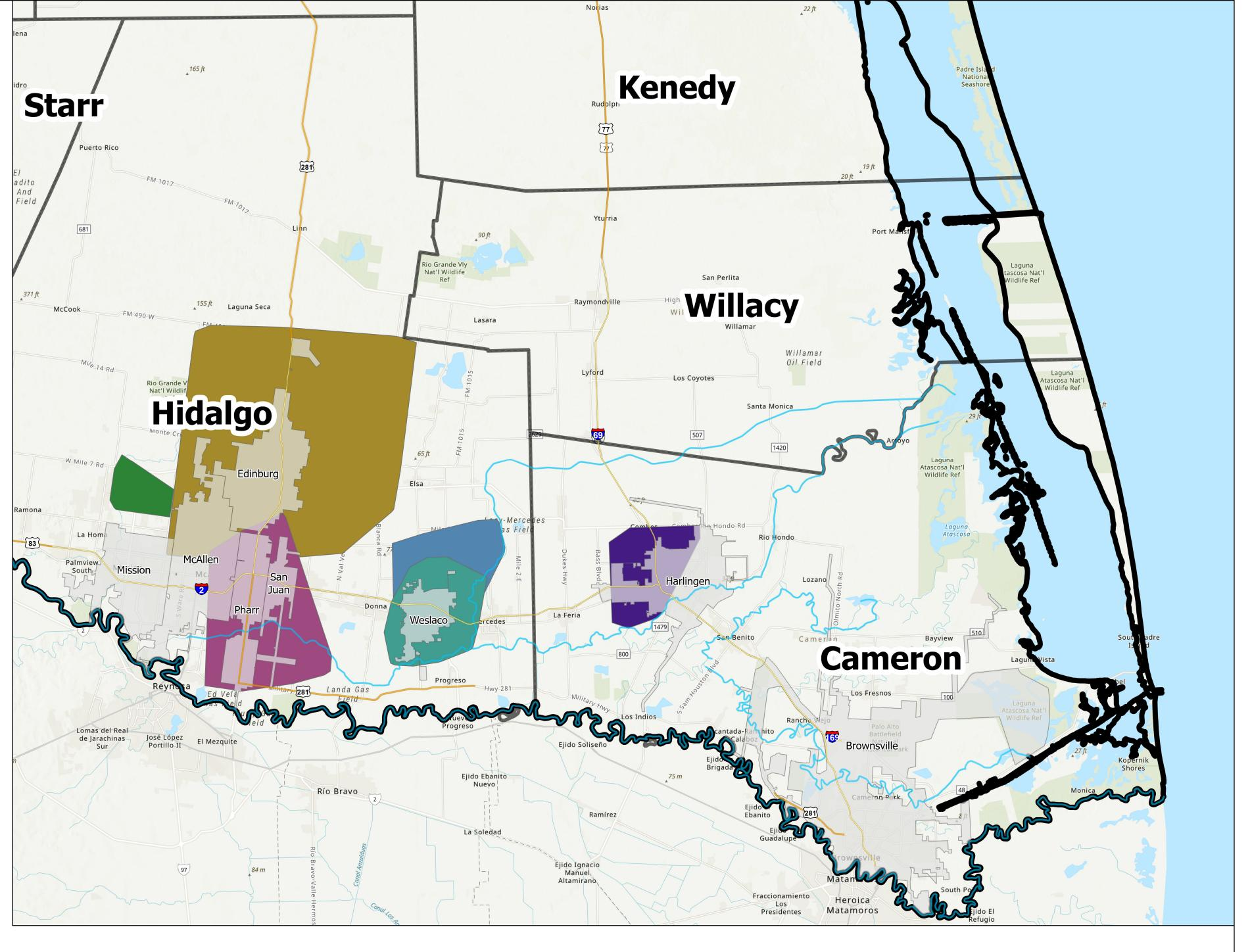
MAP 21: RECOMMENDED FLOOD MANAGEMENT STRATEGIES



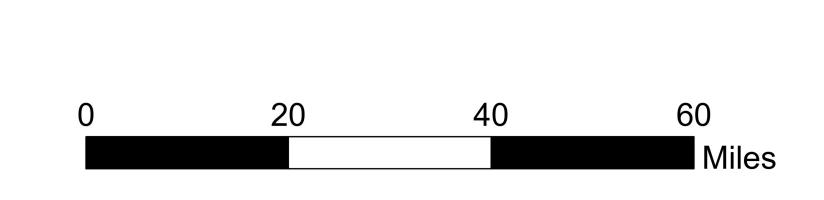








MAP 22: MODEL COVERAGE





HALFF ASSOCIATES, INC. 5000 WEST MILITARY HIGHWAY SUITE 100 MCALLEN, TEXAS 78503

(956) 664-0286

WWW.HALFF.COM